Surname	Centre Number	Candidate Number
First name(s)		0



GCSE

C111U20-1



TUESDAY, 7 JUNE 2022 - AFTERNOON

GEOGRAPHY A – Component 2 Environmental and Developmental Issues

1 hour

For Exa	For Examiner's use only				
Question	Maximum Mark	Mark Awarded			
either 1	34				
or 2	34				
SPaG	4				
either 3	16				
or 4	16				
Total	54				

ADDITIONAL MATERIALS

In addition to this paper you may use a calculator and a ruler if required.

INSTRUCTIONS TO CANDIDATES

Use black ink or black ball-point pen. Do not use gel pen or correction fluid.

You may use a pencil for graphs and diagrams only.

Write your name, centre number and candidate number in the spaces at the top of this page.

Answer one question in Section A.

Answer **one** guestion in Section B.

Additional space is provided for some questions within the booklet (if required). If further space is required for any question, you should use the lined page(s) at the end of this booklet. The question number(s) should be clearly shown.

INFORMATION FOR CANDIDATES

The number of marks is given in brackets [] at the end of each question.

Your ability to spell, punctuate and use grammar and specialist terminology accurately will be assessed in your answer to question 1(d) or 2(d)(ii).



SECTION A: CORE THEMES

Answer **one** question in this section.

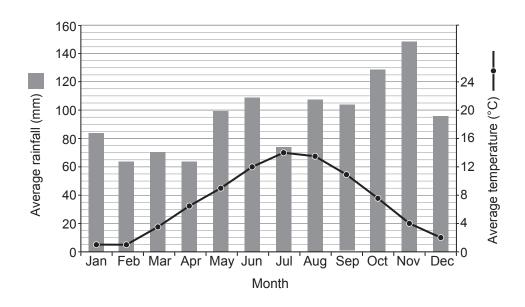
Choose **either** Question 1 (Theme 5: Weather, Climate and Ecosystems) **or** Question 2 (Theme 6: Development and Resource Issues).

			THE	ME 5: Weather, Cl	imate and Ecos	systems	
1.	(a)	(i)	Complete the climate. Choo	paragraph which cose your answers fr	lescribes the diff om the box belo	erences betweer w.	weather and [3]
		at	mosphere	precipitation	short	long	air
			clouds	climate	forecast	quaternary	
			Weather is th	e day to day chang	es in the		It includes
			changes in te	mperature,		, sunshine and	wind. The
			climate descr	ibes the average co	onditions of a pla	ace over a	
			period of time).			
		(ii)	Describe the UK.	conditions associa	ted with maritime	e and continental	climates on the [4]
			Maritime				
		•····					
			Continental				



PMT

Graph 1.1 – Temperature and rainfall in Cumbria, North West England.



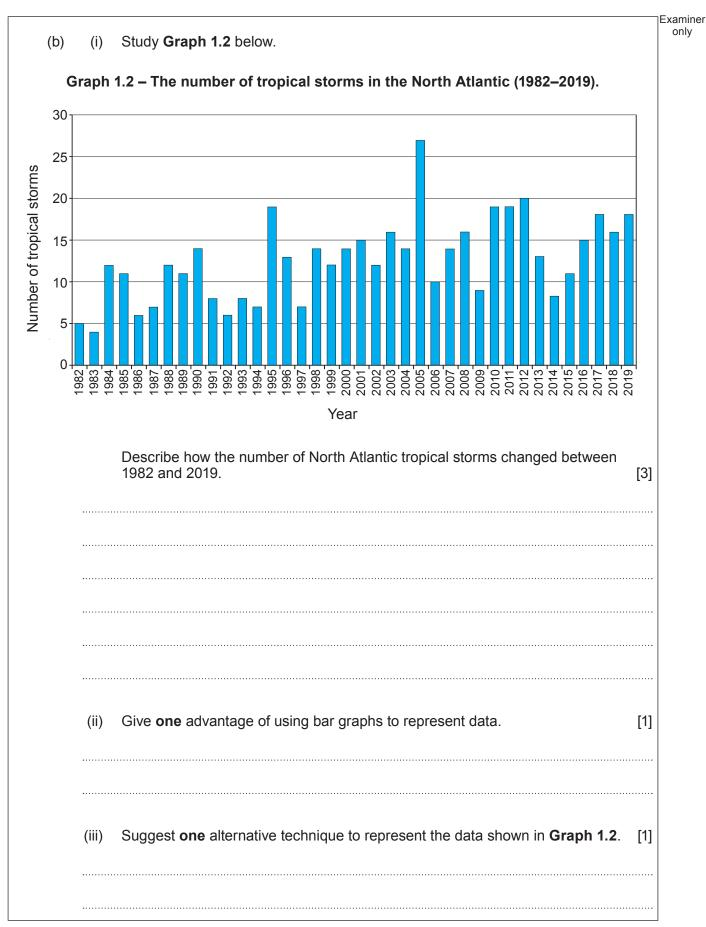
Choose **three** correct statements from the box below to describe the temperature and rainfall patterns in Cumbria. [3]

	Tick (√)
The month with the highest rainfall is November.	
The month with the lowest rainfall is January.	
The average rainfall total in Cumbria is 700 mm per year.	
The average temperature range in Cumbria is 13 °C.	
The average rainfall total in Cumbria is 1,160 mm.	

(iv)	Give one reason why rainfall amounts vary in different parts of the UK.	[2]
		· · · · · · · ·



only





© WJEC CBAC Ltd.

PMT

(iv)	Low pressure hazards (storms) can have negative impacts on people. Exp why.

•••••	
•••••	
•••••	
•••••	
•••••	
•••••	
•••••	
•••••	
	Additional space for 1(b)(iv) only:
•••••	



(c)	(i)	Give one reason why the intensity of storms might increase over time.	[2]
	(ii)	Give one natural cause of climate change.	[1]



© WJEC CBAC Ltd.

Resource Box 1.3

UK.

(d)

- Rare species of reptiles, birds, plants, and insects are found in Studland.
- Studland is a Site of Special Scientific Interest (SSSI) and is managed by the National Trust.

7

- 25,000 people per day can visit the beach and dunes in summer.
- Visitors damage the ecosystem with litter, fires and erosion, harming plants and animals.
- The strategies used to manage the area include pathways, fencing off areas, and providing bins and designated areas for barbecues.



Studland beach in summer



Walkway through Studland sand dunes



Sand dunes fenced off for protection in Studland



Turn over. © WJEC CBAC Ltd. (C111U20-1)

	Evaluate the impact of human activity on small-scale ecosystems in the UK. Your ability to spell, punctuate and use grammar and specialist terminology accurately	[8] v
	Your ability to spell, punctuate and use grammar and specialist terminology accurately will be assessed in your answer to this question.	[4]
		· · · · · •
		· · · · · ·
		·····•
•••••		· · · · · ·
		· · · · · · ·
		·····•
•••••		· · · · · ·
		· · · · · ·
		· · · · · ·
		· · · · · ·
		· · · · · ·
•••••		· · · · · ·



© WJEC CBAC Ltd.

PMT

l		only
	Additional space for 1 (d) only:	

End of Question 1

Turn to page 18 for Section B



0 6

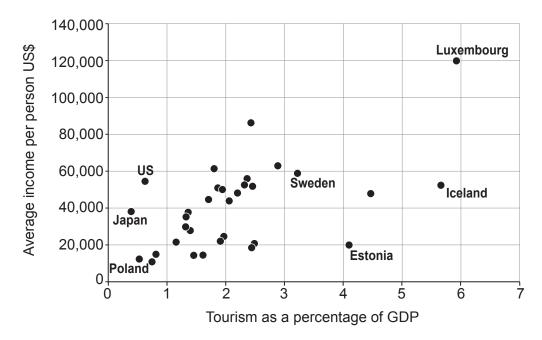
THEME 6: Development and Resource Issues

Examiner only

If you have answered question 1, do not answer this question and turn to page 18 for Section B.

2. (a) Study Graph 2.1.

Graph 2.1 – The relationship between a country's average income per person and its percentage of GDP as income from tourists.



(i) Plot the point for the UK on **Graph 2.1** using the information in the box below. [2]

Average income US\$	Tourism as a percentage of GDP
45,000	1.5

(ii)	Describe the relationship between average income and tourism as shown on Graph 2.1 .	[1]



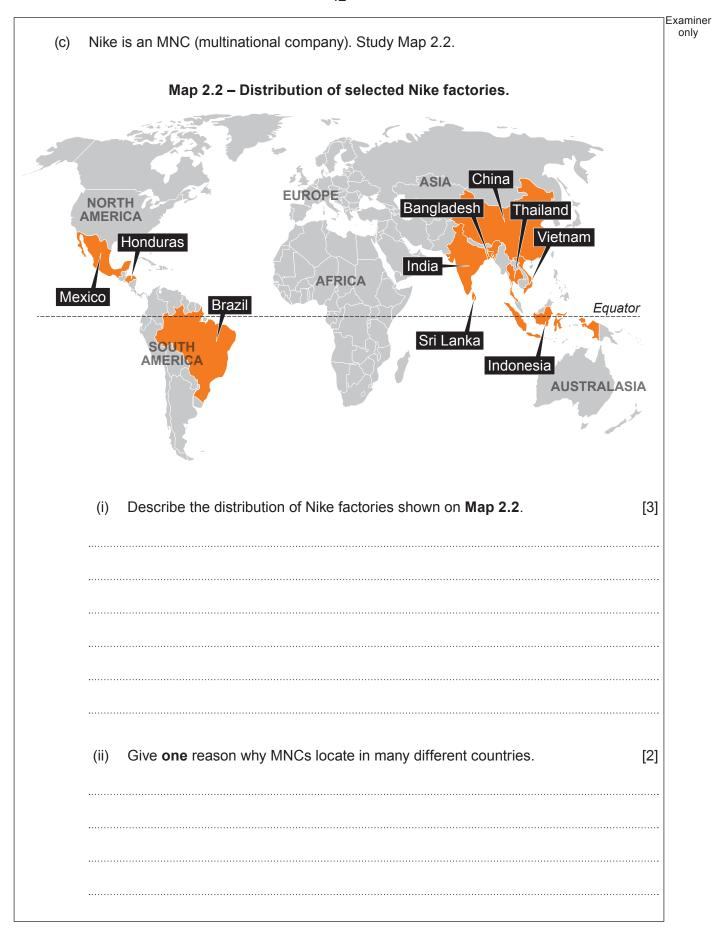
© WJEC CBAC Ltd.

PMT

201	
110	
2	7

	(iii) 	Give two disadvantages of using a scatter graph to present this information. Disadvantage 1	[2]
		Disadvantage 2	
(b)	(i)	Give two causes of the growth of the global tourist industry. Cause 1	[2]
		Cause 2	
	(ii) 	Describe how tourism can have negative effects on people.	[4]







© WJEC CBAC Ltd. (

PMT

(I	iii)	Give two positive impacts that MNCs can have in the countries in which they locate. [2] Impact 1
		Impact 2
 (i 	iv)	Give one reason why MNCs can have negative impacts in the countries in which they locate. [2]
(d)	(i)	Water resources need to be managed sustainably. Explain why. [6]



© WJEC CBAC Ltd. (C111U20-1) Examiner

xaminer
only

Additional space for 2 (d)(i) only:

(ii) Study the information in **Resource Box 2.3** about the Grand Renaissance Dam (GRD) in Ethiopia.

Resource Box 2.3



The construction site of the dam



The location of the Grand Renaissance Dam

- The dam is being constructed on the River Nile and will allow Ethiopia to control the flow of the river. Construction is due to be completed in 2023.
- There are concerns about a lack of water flowing downstream (north) from the dam into Egypt.
- Egypt relies on the Nile for transport and for 90% of water supplies. This includes water for agriculture.
- Some people are worried that the dam could lead to conflict between Ethiopia and Egypt.
- Ethiopia, Sudan, South Sudan, Kenya and Eritrea will benefit from the power generated by the dam.
- Serious flooding could also be reduced in Sudan.



© WJEC CBAC Ltd.

	Vour ability to spall punctuate and use grammer and anasislist terminals as	
	Your ability to spell, punctuate and use grammar and specialist terminology accurately will be assessed in your answer to this question.	
*********		•••
•••••		
•••••		
•••••		•••
•••••		
•••••		
•••••		•••
•••••		
*********		•••



Additional s	pace for 2 (d)(ii) only:	
	End of Question 2	



© WJEC CBAC Ltd.

BLANK PAGE

PLEASE DO NOT WRITE ON THIS PAGE



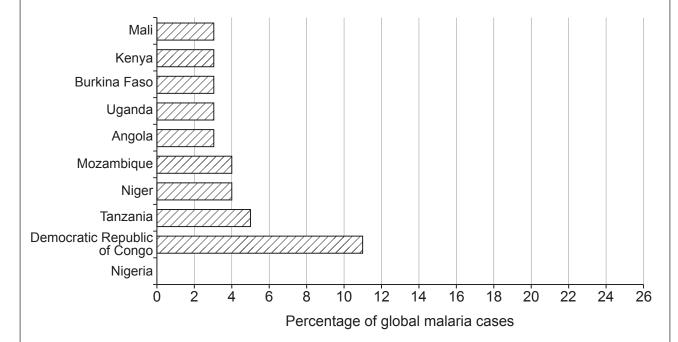
SECTION B: OPTIONS

Answer **one** question in this section. Choose either Question 3 (Theme 7) or Question 4 (Theme 8)

THEME 7: Social Development

3. (a) Study **Graph 3.1**.

Graph 3.1 – Percentage of global malaria cases.



(i) **Graph 3.1** shows information about global malaria cases. Complete the graph using the figures for Nigeria in the box below. [1]

Country	Percentage of global malaria cases
Nigeria	24

[1]

.....%



© WJEC CBAC Ltd.

(C111U20-1)

Examiner only

(iii)	Give two ways in which malaria can be tackled. [2
	Way 1
	Way 2
•••••	······································
(iv)	Health indicators can be used as a measure of social development. Explain why. [4
•••••	
•••••	



(b) Study the information about HIV in Nigeria in Resource Box 3.2.

Resource Box 3.2

- In 2019 in Nigeria, 1.9 million people were living with HIV.
- The GNI in Nigeria in 2019 was US\$ 2030. In the UK it was US\$ 42,370.
- There were 45,000 deaths linked to HIV/AIDS in 2019.
- 58% of people with HIV were women.
- Nigeria had the second largest HIV rate in the world.
- Very few people with HIV have access to treatment.
- Charities in Nigeria are raising awareness of the need to be tested and treated for HIV and AIDS.
- Young adults are the main target group for these campaigns.
- International organisations such as UNICEF are trying to support the Nigerian government with testing and treatment for children.



Campaign on World AIDS Day in Nigeria

. To what extent do [8]	-Saharan countries such as Nigeria.	HIV can be easily tackled in sul you agree?



© WJEC CBAC Ltd.

	Exa
Additional space for 3 (b) only:	
End of Question 3	

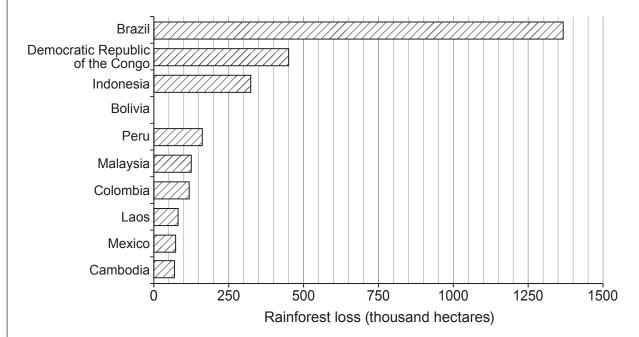


THEME 8 – Environmental Challenges

If you have answered Question 3, do not answer this question.

4. (a) Study the information in **Graph 4.1**.

Graph 4.1 – Area of rainforest loss in selected countries in 2019 (thousand hectares).



(i) Complete the **Graph 4.1** using the figures for Bolivia below.

[1]

Country	Area of rainforest loss in 2019 (thousand hectares)
Bolivia	300

(ii) Give the number of hectares of rainforest loss for Democratic Republic of the Congo.

[1]

..... thousand hectares



© WJEC CBAC Ltd.

(iii)	Give two human activities which cause rainforest destruction. [2] Activity 1
	Activity 2
(iv)	Increasing consumerism has negative impacts on the environment. Explain why. [4]



(b) Study the information in **Resource Box 4.2** about the impact of climate change in Democratic Republic of the Congo (DRC).

Resource Box 4.2

- The GNI in Democratic Republic of the Congo (DRC) in 2019 was US\$ 520. In the UK it was US\$ 42,370.
- In DRC, people often experience hunger, epidemics, and political instability.
- These conditions are likely to get worse because of the impacts of climate change.
- The effects of climate change in DRC are likely to include food and water shortages and rising temperatures.
- DRC is ranked as the 12th most vulnerable country globally to climate change, and the 5th least prepared.
- Organisations (government and NGOs) are working with local communities in DRC to help them cope with the effects of climate change.
- Projects include tree planting to provide shade, protect water supplies and prevent soil erosion.



Small-scale farming project to protect the environment and livelihoods

The impacts of elimate change can be easily managed in countries such as Domogratic

	Republic	of the Congo	(DRC). To w	hat extent d	o you agree?	antines such a	[8]
•••••							
•••••							



© WJEC CBAC Ltd. (C111U20-1)

Additional sp	pace for 4 (b) only:		
	End o		
	End o	of Question 4	
	End o		



Question number	Additional page, if required. Write the question number(s) in the left-hand margin.	Examiner only
		1



Question number	Additional page, if required. Write the question number(s) in the left-hand margin.	Examiner only



BLANK PAGE

PLEASE DO NOT WRITE ON THIS PAGE

